WELCOME

Beverly S. Sheffield Northwest District Park Vision Plan Community Meeting #1 – What We've Heard May 4, 2021





This session is being recorded and will be posted on the project website



We ask all participants to please keep your mics muted during the presentation.



We want to hear from you! Go to pollev.com/AustinParks512 to answer our questions during the presentation.



Should you have questions/comments, please use the chat feature to share.


Ω	A
H	P

The meeting facilitator will provide an opportunity for you to share your questions & comments.

Zoom Housekeeping



- Project Team
- Poll Everywhere
- Park Background
- Park Vision Plan
- Pool Update
- Dam Update
- What We've Heard
- Next Steps
- Poll Everywhere
- Comments & Questions
- How to Stay Involved



Meeting Agenda



In Today's Meeting:

Darcy Nuffer

Landscape Architect / Project Contact City of Austin Parks and Recreation Department

Drew Carman

Director of Park Planning and Design/ Project Manager RVi Planning and Landscape Architecture

Nhasala Manandhar

Designer RVi Planning and Landscape Architecture

Patrick Beyer – Aquatic Facilities Renovation Landscape Architect / Project Manager City of Austin Parks and Recreation Department

Annabell Ulary – Dam Improvements Engineer / Project Manager City of Austin Watershed Protection Department

Vision Plan Team

Other Team Members:

Rifeline - Public Involvement Consultant

Hicks & Company - Environmental Consultants

Jose I. Guerra, Inc. - Civil Engineering Consultants

Cotera + Reed Architects - Architectural Consultants

Altura Solutions - Accessibility Consultant



The Austin Parks and Recreation Department is working with the community to create a new vision for Beverly S. Sheffield Northwest District Park

The purpose of this Vision Plan for this 31 Acre Park is to:

- Engage the community in creating a vision of the Park's future.
- Create a plan to guide phased implementation of the vision.



Project Introduction




- Limitations on certain types of improvements within floodplain
- Access points and circulation
- Limited sense of arrival
- Fragmented park areas
- Accessibility
- Pond water quality
- Trail network connectivity



Site Constraints





Originally part of a 3,000-acre tract owned by Texas Land Grant recipient George Washington Davis for his service at the Battle of San Jacinto, the land was home to a quarry that provided stones for the second Texas Capitol.









On July 14, 1955, the Austin City Council authorized the \$46,000 purchase of 30 acres in Northwest Austin as a site for a proposed recreation park.






In its first month of operation in August 1956, attendance at the new \$192,000 Olympic-size pool eclipsed that of Barton Springs.





In 1986 Northwest Park was established as a detention facility to help with flood control efforts and much of the park was excavated so that it now stands several feet below its original height.





On June 25th of 2001 Northwest District Park was renamed Beverly S. Sheffield District Park in honor of his 40-plus year career in Austin's Parks and Recreation Department that began in 1934 as a playground/activity leader and lifeguard and culminated in a 30-year stint as Director of Austin's Park and Recreation Department.

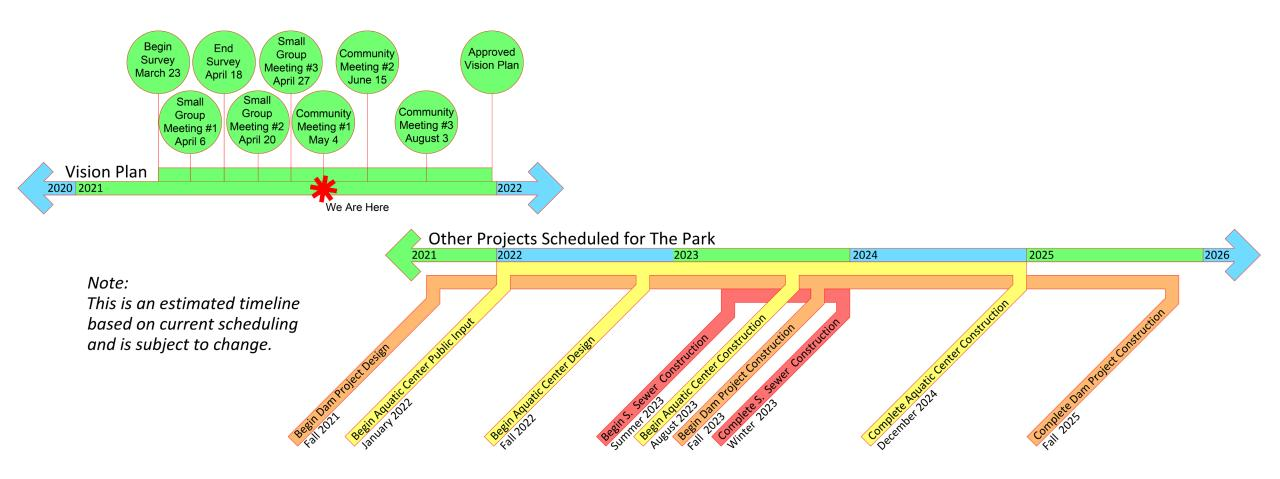




Note: This is an estimated timeline based on current scheduling and is subject to change.

Vision Plan Steps





Other Projects Scheduled for the Park





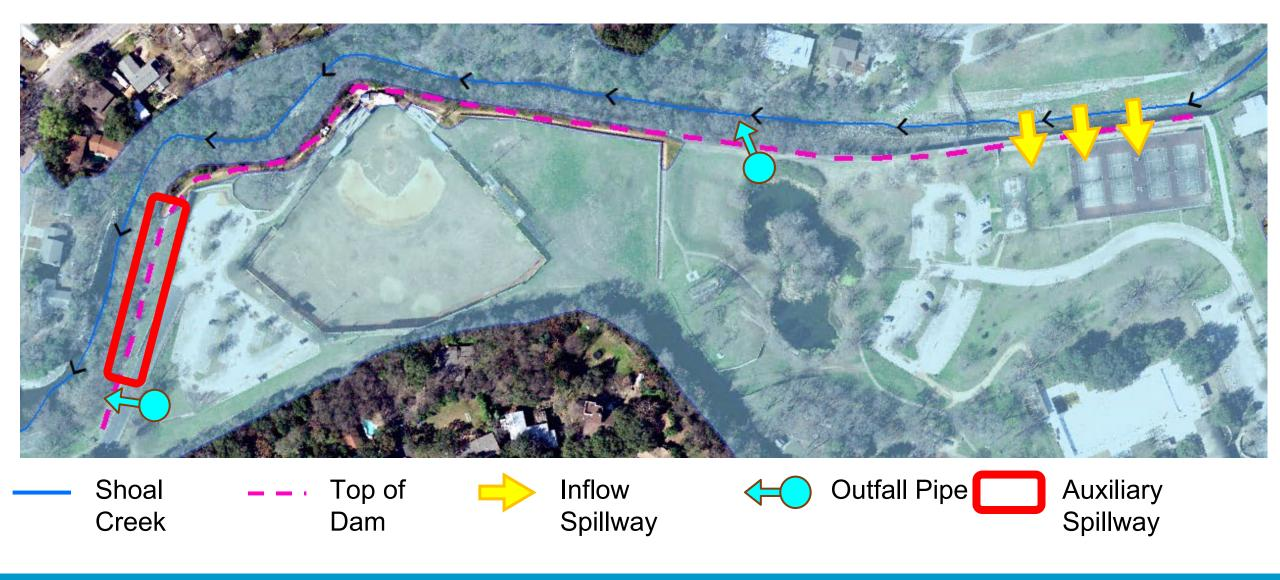
The Aquatic Center Renovation



• Upgrade the pool to serve as a Regional 50- Meter Aquatic Center Pool • Replace the main pool tank, but maintain its general configuration Recommendations Add a slide, climbing wall, or other fun activities Replace the pool deck and filtration system Site Provide new utility connections Recommendations Install stormwater system and detention Building Major renovation of existing facility Total renovation of Men's and Women's restroom Recommendations Construction new building for concessions, office and family restrooms

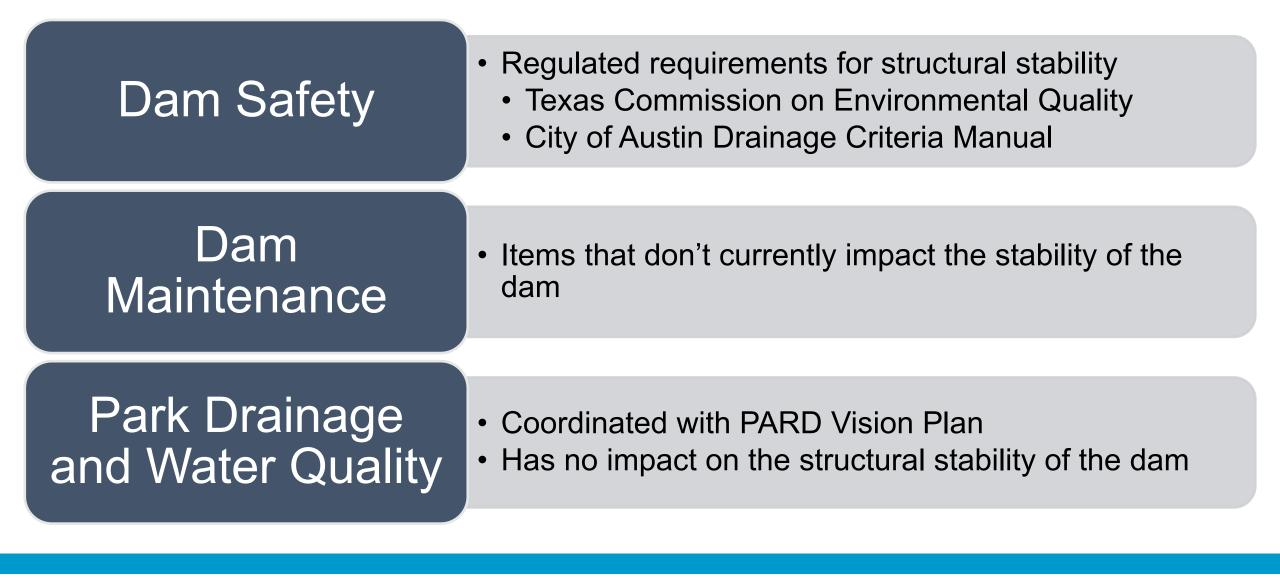
The Aquatic Center Scope Overview





The Dam & Regional Detention Facility: How it Works





The Dam & Regional Detention Facility Scope Overview





















Northwest

Park Playground











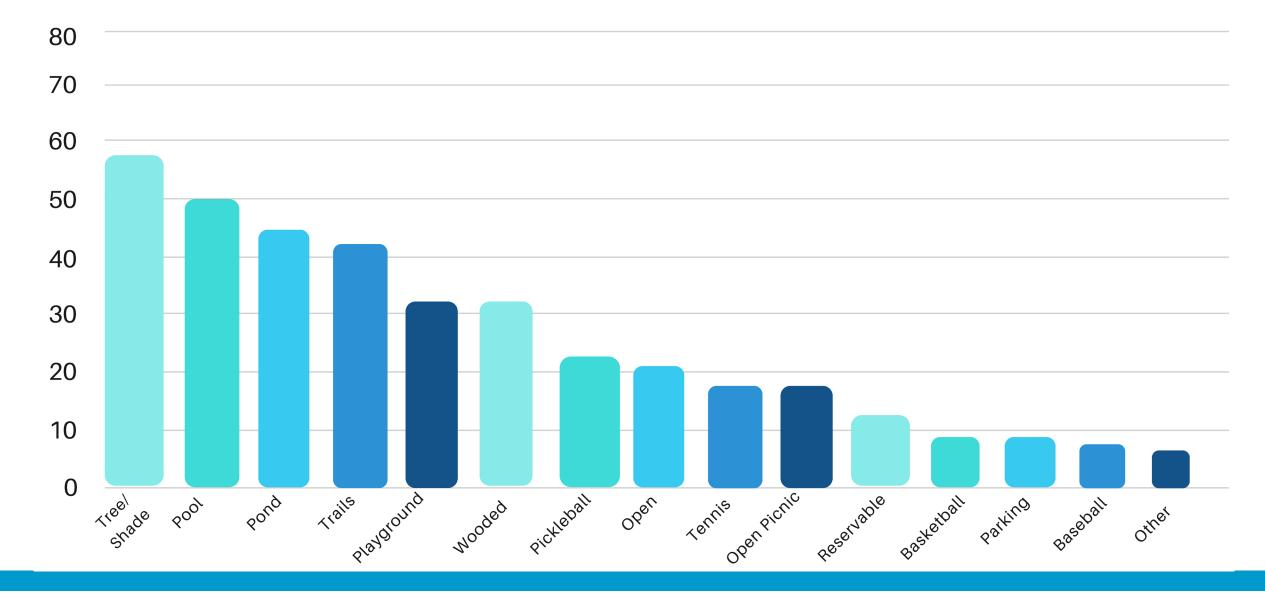






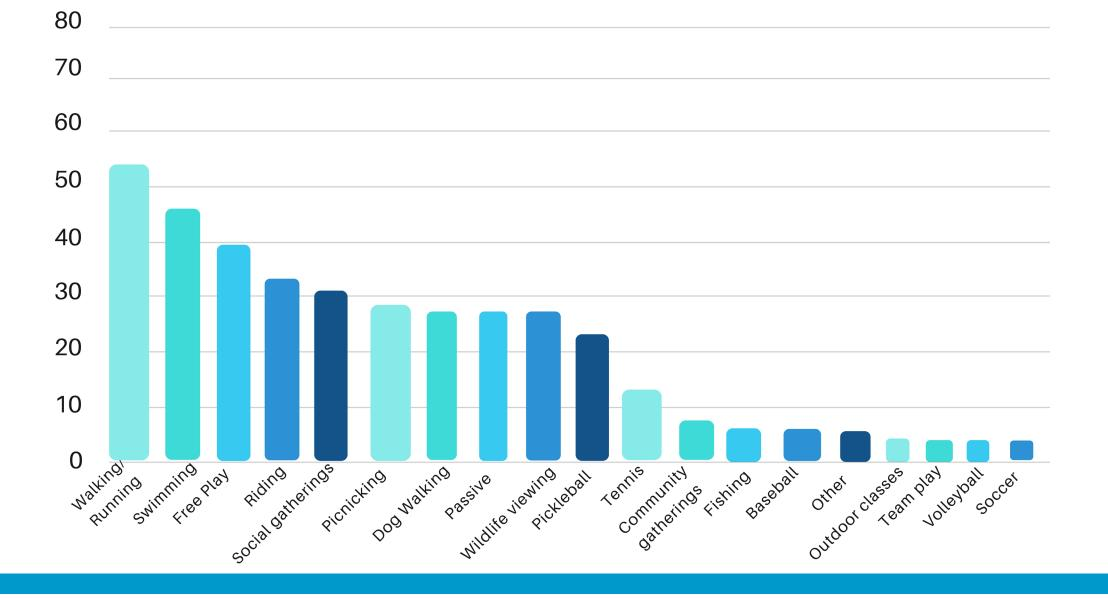
What We Have Heard So Far





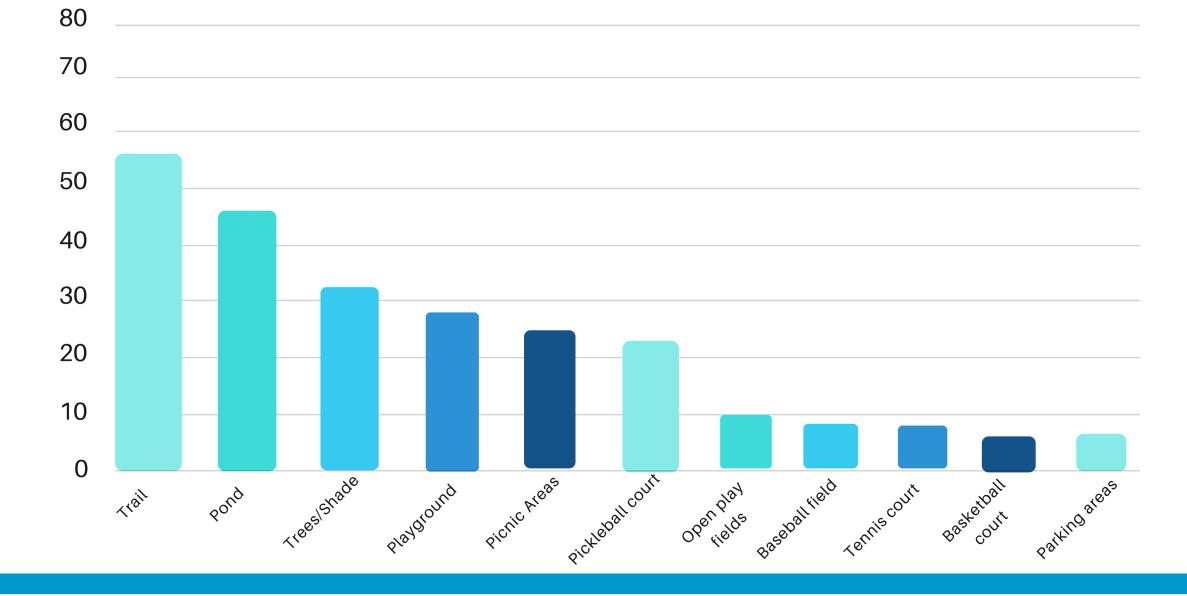
Online Survey Results – Favorite Amenities





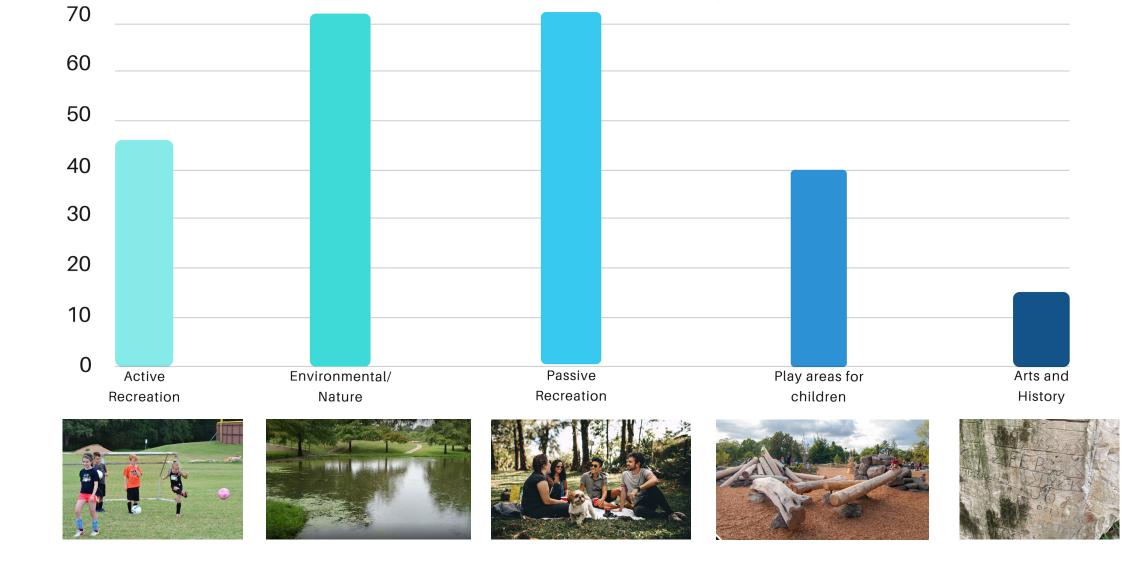
Online Survey Results – Favorite Activities





Online Survey Results – Amenities We Want to Improve





Online Survey Results – Activities We Want To Expand





Online Survey Results – What We Want To Add



Recreation, Activities & Schools	 Increase large open play field areas. Accessible connections between activity areas & parking. Parking is disjointed and excessive. Waste disposal is problematic.
Neighborhood Groups	 Provide clear wayfinding, interpretive and regulatory signage. Improve trails but don't make them all concrete. Provide a large covered area. Accessible community message board.
Nature and Environment	 Preserve and enhance the pond habitat. Provide interpretive signage / information. Maximize biodiversity. Provide more seating along trails.

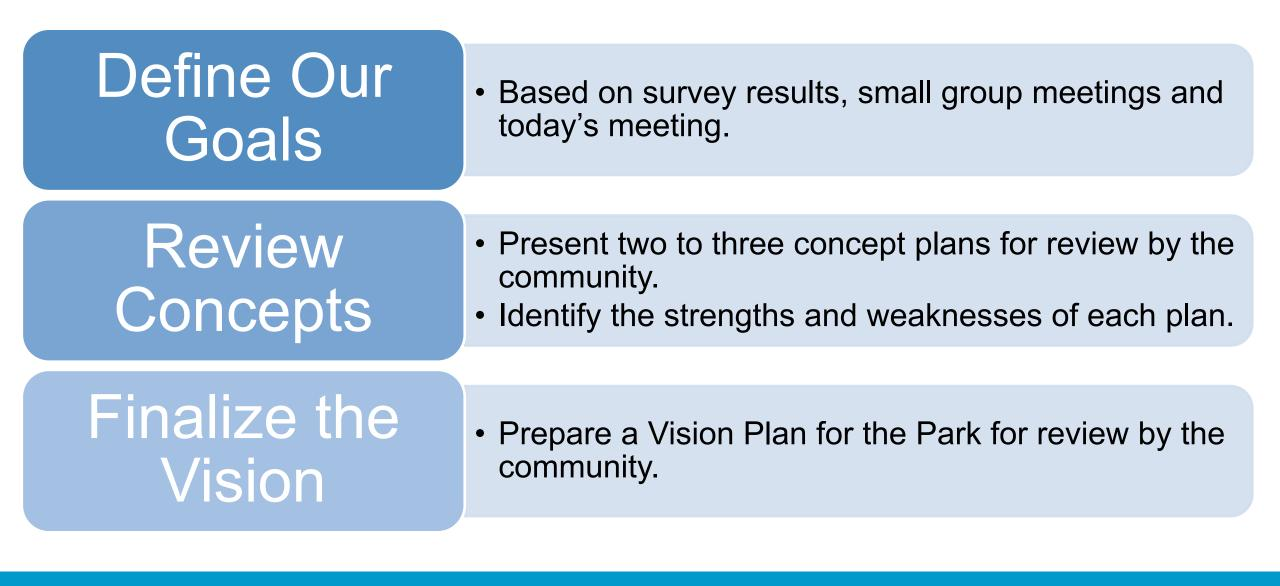
Small Group Meetings – Key Items Discussed



Enhance and preserve park natural amenities	 Preserve and enhance shade within the park Improve and maintain the duck pond Add more native habitat areas
Enhance and increase recreational amenities (active and passive)	 Support walkers and bikers with adequate trail networks Add seating for passive recreational opportunities Incorporate more open-ended active uses of the park Support existing active recreation uses (baseball, tennis, pickleball, pool)
Increase park connectivity and park identity	 Better connect the park to the neighborhood and nearby recreational amenities Enhance signage and wayfinding Create opportunities to learn about the park and its history
Balance park amenities with other City infrastructure needs	 Coordinate dam rehabilitation requirements with community needs Provide space within the vision plan for pool modernization Plan for sewer line replacement project

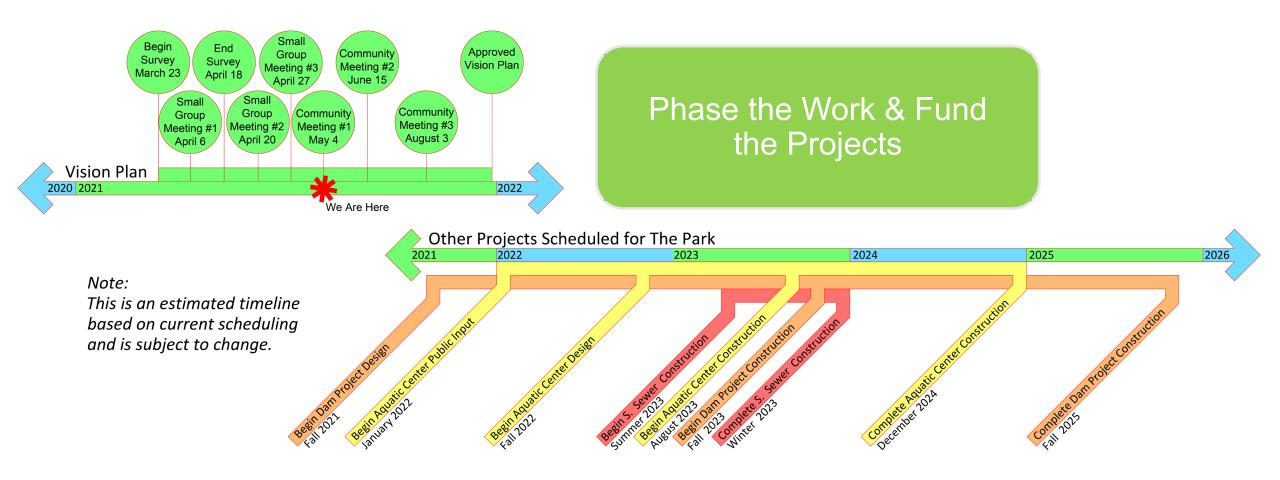
Planning Values to Guide the Vision Plan – (so far)





Next Steps





Next Steps



Pause to set up Poll Everywhere

PollEv.com/austinparks512, or Text AUSTINPARKS512 to 22333

When Questions are activated, respond at PollEv.com/austinparks512, or Text AUSTINPARKS512 to 22333 once to join

Poll Everywhere



Enhance and preserve park natural amenities	 Preserve and enhance shade within the park Improve and maintain the duck pond Add more native habitat areas
Enhance and increase recreational amenities (active and passive)	 Support walkers and bikers with adequate trail networks Add seating for passive recreational opportunities Incorporate more open-ended active uses of the park Support existing active recreation uses (baseball, tennis, pickleball, pool)
Increase park connectivity and park identity	 Better connect the park to the neighborhood and nearby recreational amenities Enhance signage and wayfinding Create opportunities to learn about the park and its history
Balance park amenities with other City infrastructure needs	 Coordinate dam rehabilitation requirements with community needs Provide space within the vision plan for pool modernization Plan for sewer line replacement project

PollEv.com/austinparks512, or

Text AUSTINPARKS512 to 22333





Comments & Questions - Use the chat or raise your hand feature to ask questions and provide comments.





Thank You For Being Involved in Your Park – We Want to Hear From You!

