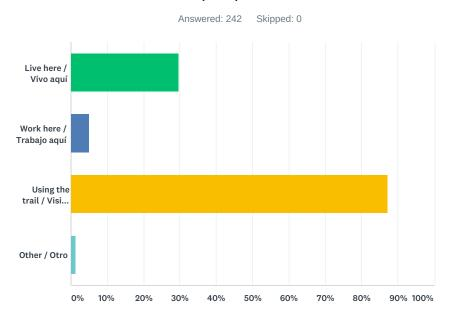
Q1 How do you engage with this park? / ¿Cómo utiliza usted este parque?



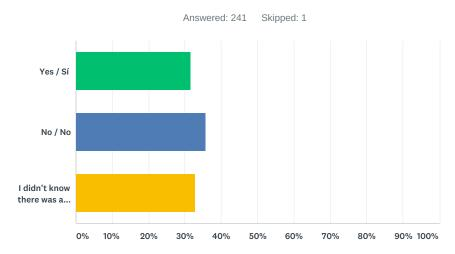
ANSWER CHOICES	RESPONSES	
Live here / Vivo aquí	29.75%	72
Work here / Trabajo aquí	4.96%	12
Using the trail / Visito el sendero	87.19%	211
Other / Otro	1.24%	3
Total Respondents: 242		

Q2 If you don't use the trail, what would bring you to it? / Si usted no utiliza este sendero, ¿que lo haría usarlo?

Answered: 28 Skipped: 214

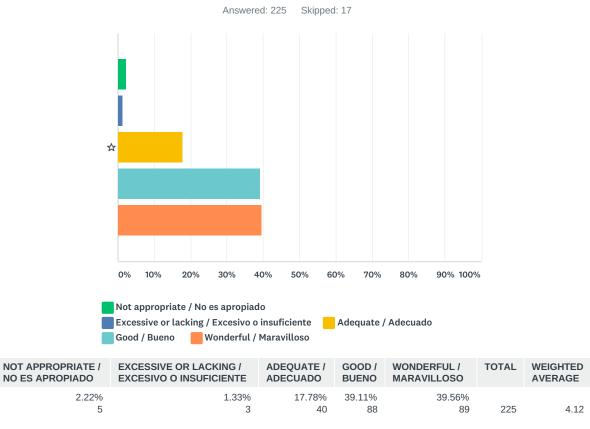
#	RESPONSES	DATE
1	Shade and a space to relax or meet with friends.	11/21/2019 11:19 PM
2	A dog park	11/21/2019 1:35 PM
3	Rainey Street Community Garden	11/20/2019 2:50 PM
4	the river	11/19/2019 9:19 PM
5	I jog the trail 2-4 times a week and look forward to the improvements.	11/18/2019 8:57 PM
6	A direct connection from the Rainey/Cummings intersection to the trail by bicycle. There is currently not a curb ramp that serves this purpose directly.	11/18/2019 3:45 PM
7	More signage to the trail	11/17/2019 11:13 PM
8	Shade and shore line access	11/16/2019 1:11 PM
9	picnic and play areas	11/15/2019 5:46 PM
10	Concept #2 would bring me there	11/15/2019 4:44 PM
11	Access to area's for lounging/ picnics.	11/15/2019 4:33 PM
12	Access to water's edge	11/15/2019 4:22 PM
13	I would like to see a children's playground. The Rainey Street area, and downtown in particular are sorely lacking in amenities for families with children.	11/15/2019 9:05 AM
14	Running and kayaking	11/15/2019 5:13 AM
15	n/a - use trail	11/14/2019 3:28 AM
16	I use the trail	11/11/2019 5:35 PM
17	I use it all the time	11/11/2019 5:24 PM
18	Not sure. Right now I don't run far enough (from South Lamar) to make it over there and I wouldn't drive to the trail.	11/11/2019 3:32 PM
19	safety features like a call box, lighting	11/11/2019 2:22 PM
20	already use and present condition of trail	11/11/2019 1:55 PM
21	Some simple exercise equipment- stretching area, pull up bar, dip bar. Enhanced plantings to enhance woodland and riparian environment and some explanatory signage about the ecosystem there	11/11/2019 6:30 AM
22	The night time entertainment around the area	11/10/2019 10:42 AM
23	It being connected with the rest of the trail system. I envision an Austin cycle/pedestrian trail that connects as many parts of Austin as possible and rivals motorized transportation paths.	11/10/2019 3:18 AM
24	My interest is preserving it for running, biking and walking. It would be a tragedy to see it commercialized like the Waller Creek Trail is being developed.	11/9/2019 9:59 PM
25	Shaded seating Access to lake	11/9/2019 7:36 PM
26	N/A	11/9/2019 6:59 PM
27	My friends who work late always complain how dark it is so they don't go running - there isn't any lighting.	11/9/2019 6:47 PM
28	coffee shop and restaurant on the water. outdoor gym	11/9/2019 6:26 PM

Q3 Did you take the first survey in October for this project? / ¿Usted participó en la Primera encuesta para este proyecto, durante el mes de octubre pasado?



ANSWER CHOICES	RESPONSES	
Yes / Sí	31.54%	76
No / No	35.68%	86
I didn't know there was a survey / No me enteré que había habido una encuesta	32.78%	79
TOTAL		241

Q4 Concept #1: How well does this Concept align with the vision of the project? Please rank: 5 stars is the highest; 1 star is the lowest.Concepto #1: ¿Qué tan bien se alinea este Concepto con la visión del proyecto? Por favor clasifique: 5 estrellas es lo más alto, y 1 estrella es lo más bajo.

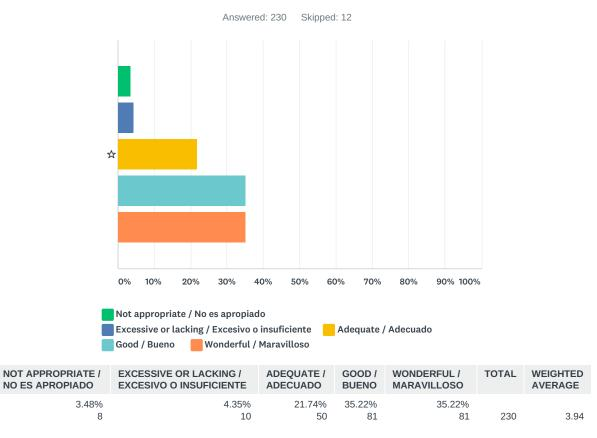


#	COMMENTS / COMENTARIOS:	DATE
1	Needs a a water access point for things like canoes or paddle boards	11/21/2019 10:20 PM
2	Prefer #1 overall layout as is, but take the Picnic Deck and the Step Stone Shore access from #2 and add it to $\#1$	11/21/2019 7:21 PM
3	For such a small space, more structured and appropriate landscape features will help activate the area and natuarally divide it into places for multiple activities and groups to gather.	11/20/2019 2:50 PM
4	The main differentiation to me is that concept one has two water access points and pairs them with picnic area. Regardless of which concept is chosen, I would hope we could get picnic areas with water access. In either concept, a direct connection from the Rainey/Cummings intersection to the trail by bicycle by adding a ramp would be helpful.	11/18/2019 3:45 PM
5	The native and riparian planting, and trail connectivity help to meet the goal of the project. I'm not sure how well the gravel water access will work over a dock or stone launch like in #2.	11/16/2019 5:13 PM
6	I like the overall design of the lawn in relation to the rest of the public space. Good overall design.	11/15/2019 10:33 PM
7	native pecan grove and gravel water access are better than plan #2	11/15/2019 5:46 PM
8	Whoever created concept #1 should probably be fired.	11/15/2019 4:44 PM
9	Love the shoreline access in Concept 2 - add to this concept instead??	11/15/2019 4:22 PM
10	I like the flow of this option more, but I don't like the gravel access to water. I prefer that aspect of concept #2 with blocks along the water providing a surface to sit maybe with feet/legs in water.	11/15/2019 4:15 PM
11	Design is too formal with a circular lawn that does not related to anything?	11/15/2019 3:44 PM
12	The trail currently lacks children's play areas. The nature play area is a great idea!	11/15/2019 3:20 PM
13	Shoreline seems wasted, similar natural areas in southside of trail.	11/15/2019 2:54 PM
14	I prefer this version	11/15/2019 2:28 PM

☆

15	Lacking amenities.	11/15/2019 9:05 AM
16	The gravel access to the water might need support. Will erode with heavy use.	11/15/2019 8:38 AM
17	Love that it keeps it green / not more concrete and workout stations.	11/15/2019 4:54 AM
L8	Just not really a big fan of the circular lawn with rather slim trails around it.	11/15/2019 2:08 AM
19	I like how the pecan grove creates a buffer/barrier to East Ave and how the lawn is encircled by native plantings. Picnic area is a lovely idea as there isn't as much of this type of seating on the trail.	11/14/2019 3:33 PM
20	I like the pecan tree grove	11/12/2019 11:52 PM
21	I like concept 1 mostly. I would add the steps to the shore from concept 2 to it.	11/12/2019 12:20 PM
22	Love that it keeps things natural.	11/12/2019 3:14 AM
23	Love the delineation of the native meadow areas. I also like the nature play space adjacent to the lawn. The native pecan grove is a lovely touch.	11/11/2019 11:01 PM
24	Not sure that having picnic areas along the trail is a good idea. Trail users won't be stopping to eat. Those picnicking will overflow on to the trail.	11/11/2019 10:25 PM
25	Picnic area will need separate compost, trash, and recycling bins with permanent educational signage that explains which bin to place waste. Nature play area should be similar to: https://metroparkstoledo.com/discover/blog/posts/discover-the-secret-forest-grand-opening-sept-14/	11/11/2019 8:05 PM
26	I think it is most important to keep the trail and trail adjacent natural. The smaller lawn and play area help foster this.	11/11/2019 6:44 PM
27	I like the smaller size of the lawn and nature play area the pecan grove (more trees!) and the addition of some picnic space near the water. It would be nice (since I mainly run and sometimes bike the trail) to reduce interference between the picnic areas and the through-traffic but I do like picnic areas closer to the water. I don't like how many "islands" there are (areas separated by walking paths) as shown in diagram.	11/11/2019 5:35 PM
28	I like the northern portion of this version very much. I prefer the larger water access of the following version. The pecan grove is a great idea.	11/11/2019 4:46 PM
29	the riparian planting removes quite a bit of enjoyable space (and/or allows folks to trample it), but it's less than concept 2	11/11/2019 4:43 PM
30	Great design. I like this setup. Would be nice if it could somehow incorporate the picnic deck from the 2nd concept into this one and a small area for a dog park. Also #11 would be nice if it were the shoreline access from Concept #2 as well.	11/11/2019 3:25 PM
31	Could use a small space for an exercise area. Love love love the pecan grove- so cool	11/11/2019 6:30 AM
32	While I love the circular structure of the paths, natural paths will eventually be made by people taking the most direct path to the trail/water eroding the planned lawn.	11/10/2019 10:18 PM
33	I love all the native planting. Pecan grove!	11/10/2019 5:56 PM
34	I would say stop blocking the lake view and cooling effect. As you are aware too much planting is wasteful water use. I would say making a docking for boats at Rainey would be appropriate.	11/10/2019 4:16 PM
35	Can the shoreline access (stone steps) of concept 2 be incorporated into concept 1?	11/10/2019 4:53 AM
36	I like this because the flow discourages cyclists and scooter riders from "cutting through" the park areas. Even though I am a cyclist, I see that this flow encourages cyclists to make their way around the park area, which is a better use of the park grounds.	11/10/2019 3:18 AM
37	Like the meadows. Prefer the native planted ares to be less divided and lawn / nature play areas adjacent to Rainey and Cummings street.	11/10/2019 1:12 AM
38	Do NOT put picnic tables here. The trash problem would be overwhelming. Some benches would be niceplaces to rest and watch the river.	11/9/2019 9:03 PM
39	Would love a kids playscape	11/9/2019 8:21 PM
10	A bit more lawn would be nice; too condensed to a single spot in this Concept	11/9/2019 7:03 PM
11	Love More shoreline access!	11/9/2019 3:53 PM
42	5 Stars. Not able to choose 5 stars all Stars were marked as I hit that choice. I do have a big problem with the lights in the picnic area. They need to be removed or for sure turned off about an hour after dus The naturalness of this choice is a big plus. The lights need to be as low and as limited as possible and only on for an hour or so. H	11/8/2019 9:11 PM

Q5 Concept #2: How well does this Concept align with the vision of the project? Please rank: 5 stars is the highest; 1 star is the lowest.Concepto #2: ¿Qué tan bien se alinea este Concepto con la visión del proyecto? Por favor clasifique: 5 estrellas es lo más alto, y 1 estrella es lo más bajo.



#	COMMENTS / COMENTARIOS:	DATE
1	Needs a a water access point for things like canoes or paddle boards	11/21/2019 10:20 PM
2	Prefer #1 overall layout as is, but take the Picnic Deck and the Step Stone Shore access from #2 and add it to #1 $$	11/21/2019 7:21 PM
3	Really enjoy the mix of city and nature in this design. The area is developing more and more, and more planned components (as opposed to natural) will help tie the area to the developing neighborhood.	11/20/2019 2:50 PM
4	Too much of the shoreline has become man-made in this design and I think residents would much prefer it to stay untouched.	11/19/2019 9:19 PM
5	The "shoreline access" is very vague. If it's hardscape or dock, it's huge. If it's natural surface, it will be a huge erosion problem. Why not just add one small dock like the one further east at Rendon Park, or west by Alta and the rowing club? Also, this one can have a pecan grove too.	11/19/2019 7:40 PM
6	The stones used for the shoreline access looks much nicer and more permanent.	11/18/2019 8:57 PM
7	I like the picnic deck and the preserving of many trees. Would like to see picnic areas paired with water access as in Concept 1. In either concept, a direct connection from the Rainey/Cummings intersection to the trail by bicycle by adding a ramp would be helpful.	11/18/2019 3:45 PM
8	The native and riparian planting, and trail connectivity help to meet the goal of the project. I prefer the stone block water edge for lake access and launch.	11/16/2019 5:13 PM
9	I like the more extensive shoreline access but don't think the rest of the design uses the space as effectively	11/15/2019 10:19 PM
10	Both show good listening by the designers, but this version appears more useful, and the shoreline steps are a better idea for durability. Also, making the water's edge into steps/seats opens up access compared to uncertain, loose gravel.	11/15/2019 10:06 PM

☆

11	I would be very happy with this design, but I just believe the other design is more aesthetically pleasing	11/15/2019 5:49 PM
12	God created concept #2 on the eighth day.	11/15/2019 4:44 PM
13	Love this design.	11/15/2019 4:33 PM
14	Love the water access	11/15/2019 4:22 PM
15	I don't like the angularity of the trails with this one as much as the other. Also trails seem redundant with each other around the #11 & #12 markers. I like the way the shoreline access works better. I prefer this option overall, but perhaps a hybridization would get at what's great about each.	11/15/2019 4:15 PM
16	Love accessing the water and the open lawns. This concept embraces the trail head as a part of the trail and not as an extension of the street and high rises.	11/15/2019 3:44 PM
17	Seems like more of what other parts of the trail already have. I don't see this drawing more people to the trail, if that is the objective.	11/15/2019 3:20 PM
18	To me, a lawn and shoreline access are key. Both plans have a good lawn, but this Concept 2 seems to have the best shoreline access (similar to Auditorium Shores, from the looks of it).	11/15/2019 3:00 PM
19	Please dont use the same equipment as found in the S 1st/ Riverside Trailhead. They are horrible since they were upgraded 10 years ago nobody uses them anymore. Use simple pull up bars with smaller width bars.	11/15/2019 2:54 PM
20	As an avid paddle board user, I appreciate the water access	11/15/2019 2:51 PM
21	A little bit better but still lacking a playground.	11/15/2019 9:05 AM
22	Lacks integration with the lake. You can put the picnic and exercise features anywhere.	11/15/2019 4:54 AM
23	Definitely prefer the wider and more direct paths here. I also like the shoreline restoration.	11/15/2019 2:08 AM
24	I feel like concept 2 does a better job meeting the urban environment with the natural area of the lake.	11/15/2019 12:59 AM
25	i'm afraid the picnic deck would become a homeless camp. the bathroom over there already has overnight guests, which can be really scary while running in the early morning hours.	11/14/2019 9:43 PM
26	I'm not a huge fan of the exercise equipment on trails. Always looks a bit unsightly and takes away from the natural beauty. Not heavily utilized either in my experience. Plan 2 is not as "natural" or respectful of the trail/lake and natural beauty as Plan 1 in my opinion.	11/14/2019 3:33 PM
27	Concept 2 is too boxy, but I like steps giving access to the water better than just gravel down to the water in $\#1$	11/12/2019 12:20 PM
28	If their performance on the rest of the trail is any indication, it is doubtful that the parks department will be able to keep a picnic deck maintained.	11/11/2019 10:25 PM
29	Love the water access in design 2	11/11/2019 9:57 PM
30	This looks shadeir, but doesn't really provide any new adult uses. The lawn already(sort of) exists.	11/11/2019 9:34 PM
31	Picnic area will need separate compost, trash, and recycling bins with permanent educational signage that explains which bin to place waste. Nature play area should be similar to: https://metroparkstoledo.com/discover/blog/posts/discover-the-secret-forest-grand-opening-sept-14/	11/11/2019 8:05 PM
32	I don't think there should be as big a lawn or a picnic deck. The trail should remain a walk through nature, neither manicured nor focusing on non-trail activity.	11/11/2019 6:44 PM
33	Would prefer to see more tree plantings and a picnic area right next to the roads is not ideal. The lawn area is overly large.	11/11/2019 5:35 PM
34	I really like the picnic area and better access to the water for kayaks/SUPs/canoes. I think the combination of shading and open lawn is important. Would love to see a climbing playground.	11/11/2019 5:31 PM
35	I really like the large block steps leading down to the water! Picnic tables a great idea. Restroom helpful.	11/11/2019 5:24 PM
36	I like the southern portion of this version very much. I prefer the pecan grove and civic layout of the previous version.	11/11/2019 4:46 PM
37	the riparian planting removes quite a bit of enjoyable space (and/or allows folks to trample it)	11/11/2019 4:43 PM
	I like this one	11/11/2019 3:30 PM
38	Does it all. Hate to not see pecan grove	11/11/2019 6:30 AM
	Does it ail. Thate to not see pecan grove	
38 39 40	Makes sense to have an area of shoreline access. Maybe even a short boardwalk like the south side.	11/11/2019 3:36 AM
39 40	Makes sense to have an area of shoreline access. Maybe even a short boardwalk like the south	11/11/2019 3:36 AM 11/10/2019 10:46 PM
39	Makes sense to have an area of shoreline access. Maybe even a short boardwalk like the south side.	

44	I believe the shoreline access steps as pictured will be expensive and difficult to maintain	11/10/2019 3:35 AM
45	See above - encourages use of park as a cut-through.	11/10/2019 3:18 AM
46	Not a big fan of the decking.	11/10/2019 2:53 AM
47	Like concept one better	11/10/2019 2:37 AM
48	Like that lawn is adjacent to streets. Prefer lawn and nature play to be smaller and more native plantings / meadow areas.	11/10/2019 1:12 AM
49	I like the improved water access	11/9/2019 11:32 PM
50	would love to see more exercise equipment. you should look at Dallas and Houston as examples	11/9/2019 10:50 PM
51	expanding the Pecan trees is a great Texas idea	11/9/2019 10:29 PM
52	I don't like the "picnic deck". That will quickly generate demands for food trucks and other commercialization. It's supposed to be a quiet place and there just isn't enough depth in the park and shoreline to add much.	11/9/2019 9:59 PM
53	Really like the shore access	11/9/2019 9:28 PM
54	love the shoreline	11/9/2019 9:25 PM
55	The shoreline is better. A picnic deck closer to the street makes more sense. Overall, it's less frenetic.	11/9/2019 9:24 PM
56	Do not put in exercise area.	11/9/2019 9:03 PM
57	Prefer the more natural (Other) option	11/9/2019 8:21 PM
58	Lake access and deck best feature Don't care for exercise area	11/9/2019 7:36 PM
59	Exercise area and stone shoreline access make this more unique. If those could be added to first design, it would be perfect.	11/9/2019 7:03 PM
60	Better shoreline access would be nice! Currently the boarder is overgrown and if trimmed still rough at waters edge. The residents would use the shoreline to enter paddle boards there more than the ramp located 800 yards East. Would be easier access to Rainey residents - the wouldn't have to drive the paddle boards as the location is more walkable closer to the proposed changes.	11/9/2019 6:47 PM
61	Concept 1 seems to have more spaces for people to play, lounge, picnic rather than just one area. With some separation by the trails, the spaces seem more separate and private	11/9/2019 6:33 PM
62	Too much lawn. A more natural habitat is nicer.	11/9/2019 6:10 PM
63	Somewhat like water access just too massive. Do not like picnic area! Do not like the exercise	11/8/2019 9:11 PM

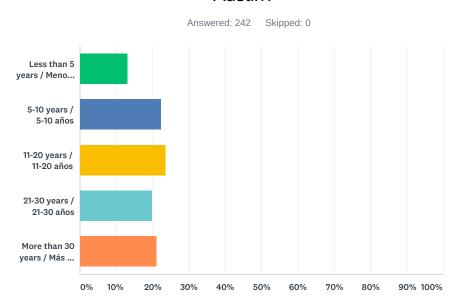
Q6 Other Comments / Otros comentarios:

Answered: 33 Skipped: 209

#	RESPONSES	DATE
1	In either concept a fenced area for dogs would a great win for residents. Currently we use the land behind the MACC as a spot to meet. Of course this is not a leash free area, but one used everyday by residents. And as you may have noticed thousands of more people will be moving to the area with more fuzzy friends.	11/21/2019 1:35 PM
2	What is wrong with the existing boat ramp like 100 yards east? Or just a little further, the docks at Alta? Who will maintain all this native planting area? The Rainey tower people I hope, because I doubt PARD's ability to do it.	11/19/2019 7:40 PM
3	more trees is always better	11/17/2019 6:15 PM
4	I prefer Concept #2, but would like to see if there is a way to blend the "pecan grove" from #1 into #2. Additionally I think the exercise area along the trail provides a nice use and adjacency.	11/16/2019 5:13 PM
5	Make it a 24 hour park. We need more 24 hour spaces.	11/16/2019 2:07 AM
6	I prefer concept 1's break b/w trail and lawn	11/15/2019 10:15 PM
7	I think these both look like great options. Both are aligned with the vision crafted through previous input, though in different ways. I love the idea of steps down to the water. Does that have any benefits/detriments to the streambank to consider? I've noticed that trail users are really drawn to access points to the water, even if they don't consciously realize it. I wonder if gravel water access (#11 in Option 1) presents a danger of erosion. If so, it is probably better to build out an attractive, durable access point that is purpose-built for lots of human interaction.	11/15/2019 7:27 PM
8	This area should be as accessible as possible for disabled people, especially for wheelchair users. They deserve to be able to access the trail and waterfront, as well as all amenities! Accessible picnic tables, water fountains, wide concrete/asphalt sidewalks, curb ramps, etc.	11/15/2019 7:19 PM
9	Need more dog poop bags.	11/15/2019 4:44 PM
10	Thank you, Trail Foundation and Intracorp for kicking this off	11/15/2019 4:22 PM
11	Thank you for the work you do.	11/15/2019 4:15 PM
12	I like concept 1 the best but am concerned about the "gravel water access" becoming erroded and unusable. If concept 1 had the same limestone stepped water access as concept 2, it would be an amazing design.	11/15/2019 3:28 PM
13	A fishing pier with shade would be well used and has been requested by folks for this area before. I hope this can be considered! Also, lighting along the trail for this portion is needed as that area gets very dark at night and is somewhat remote.	11/15/2019 3:00 PM
14	We need the trash receptacles to be emptied more regularly. Trash overflow results in a lot of refuse ending up in the lake.	11/15/2019 2:51 PM
15	Please consider adding a playground!	11/15/2019 9:05 AM
16	Keep the natural feel of the first one but use the shoreline access of the second.	11/15/2019 8:38 AM
17	Like 1st option more, but doesn't need that many paths. More grass and plants, please.	11/15/2019 4:54 AM
18	Dog park?	11/15/2019 2:08 AM
19	Concept 1 helps to keep more nature and far less trail traffic. Much more conducive for a better experience - walking, running, etc.	11/14/2019 3:28 AM
20	i like #1 as it appears it expands the pecan grove	11/13/2019 5:25 PM
21	With the number of people envisioned to be using either concept, it is doubtful that the existing single restroom is going to be sufficient.	11/11/2019 10:25 PM
22	Pecans are messy trees, and all deciduous trees makes a barren winter view. (I kn ow I have one. More tree diversity would be better	11/11/2019 9:34 PM
23	The area farther east including Festival Gardens would be a better place to have more family-friendly spaces and be accessible to a wider demographic.	11/11/2019 6:44 PM
24	Hi how are you?	11/11/2019 5:35 PM
25	I like the stones stepping down to the water. I do not remember if I took the previous survey, but I believe I did not. Vision 2 doesn't seem to have as much shade which would be crucial in the Summer months. A bigger water fountain would also be a bonus (like at Auditorium Shores, but working).	11/11/2019 3:32 PM
26	Include plan to rotate signage about the natural features of the area. Make sure there is one standout aha kick ass feature.	11/11/2019 6:30 AM
	Like them both. I do think an exercise area every mile along the trail is a really good idea.!	

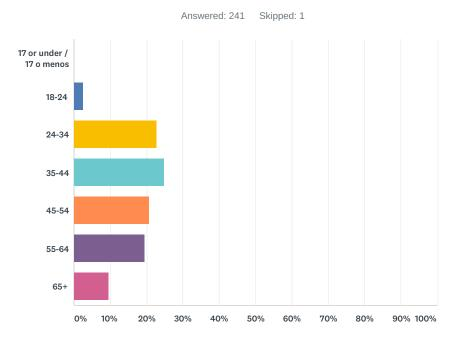
28	Overall good direction just need to aggregate areas geared toward human activity and leave native planted and riparian areas more intact / less divided.	11/10/2019 1:12 AM
29	it seems #2 has more trees which i am advocating for	11/9/2019 10:29 PM
30	Second design seems far more human-oriented.	11/9/2019 8:34 PM
31	Are you serious? This is ridiculous. 6 of one and a half dozen of the other. Go back to New York or wherever.	11/9/2019 8:10 PM
32	Why was the playground equipment taken out of this area 5-6 years ago? Nothing replaced it, and that made it much less family-friendly	11/9/2019 7:03 PM
33	I have been running on the trail for 36 years and the major issue, in my opinion, is the day-to-day maintenance of the trail. It looks shabby at times. Also, there needs to be more water stations on the south side and they need to always be working. A better soap dispenser and hand dryer needs to be installed at the Johnson Creek Trailhead than the junk currently there.	11/9/2019 6:59 PM

Q7 How long have you lived in Austin? / ¿Cuantos años ha vivido en Austin?



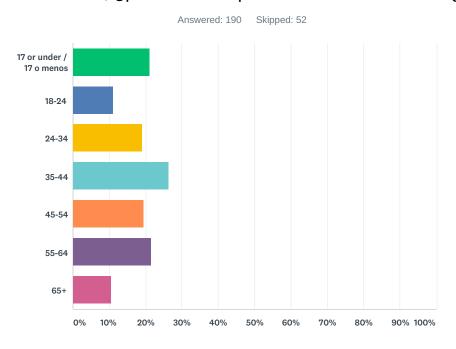
ANSWER CHOICES	RESPONSES	
Less than 5 years / Menos de 5 anos	13.22%	32
5-10 years / 5-10 años	22.31%	54
11-20 years / 11-20 años	23.55%	57
21-30 years / 21-30 años	19.83%	48
More than 30 years / Más de 30 años	21.07%	51
TOTAL		242

Q8 What is your age range? / ¿Cuál es su rango de edad?



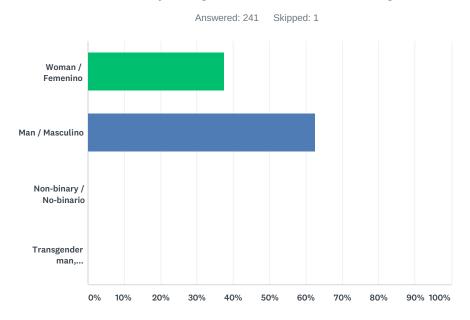
ANSWER CHOICES	RESPONSES	
17 or under / 17 o menos	0.00%	0
18-24	2.49%	6
24-34	22.82%	55
35-44	24.90%	60
45-54	20.75%	50
55-64	19.50%	47
65+	9.54%	23
TOTAL		241

Q9 Not including yourself, what other ages live in your household? / Sin incluirse usted, ¿personas de qué edades viven en su hogar?



ANSWER CHOICES	RESPONSES	
17 or under / 17 o menos	21.05%	40
18-24	11.05%	21
24-34	18.95%	36
35-44	26.32%	50
45-54	19.47%	37
55-64	21.58%	41
65+	10.53%	20
Total Respondents: 190		

Q10 What is your gender? / ¿Cuál es su género?



ANSWER CHOICES	RESPON	ISES
Woman / Femenino	37.34%	90
Man / Masculino	62.66%	151
Non-binary / No-binario	0.00%	0
Transgender man, transgender woman or different identifier / Hombre transgénero, mujer transgénero, o identificador diferente	0.00%	0
TOTAL		241

Q11 What is your race or ethnicity? / $\stackrel{\cdot}{\circ}$ Cual es su raza u origen étnico?

Answered: 190 Skipped: 52

#	RESPONSES	DATE
1	White	11/21/2019 11:19 PM
2	White	11/21/2019 9:01 PM
3	White	11/21/2019 7:50 PM
4	Caucasion	11/21/2019 7:21 PM
5	White	11/21/2019 6:39 PM
6	White	11/21/2019 1:35 PM
7	South Asian	11/20/2019 2:50 PM
8	Asian	11/20/2019 2:10 PM
9	hispanic white	11/19/2019 9:19 PM
10	white	11/19/2019 7:40 PM
11	Caucasian	11/19/2019 5:57 PM
12	white	11/19/2019 4:42 PM
13	White	11/19/2019 2:00 AM
14	Caucasian	11/18/2019 11:10 PM
15	White	11/18/2019 9:00 PM
16	Mexican American	11/18/2019 8:57 PM
17	White	11/18/2019 7:22 PM
18	White	11/18/2019 4:30 PM
19	Hispanic	11/18/2019 3:45 PM
20	White	11/18/2019 2:29 PM
21	caucasian	11/18/2019 4:35 AM
22	white	11/17/2019 11:25 PM
23	White	11/17/2019 11:13 PM
24	caucasian	11/17/2019 6:15 PM
25	White	11/17/2019 5:59 PM
26	White	11/17/2019 3:24 AM
27	White	11/16/2019 5:13 PM
28	White	11/16/2019 1:11 PM
29	Caucasion	11/16/2019 7:44 AM
30	White	11/16/2019 7:06 AM
31	Caucasian	11/16/2019 6:58 AM
32	white	11/16/2019 2:50 AM
33	White	11/16/2019 2:07 AM
34	White	11/15/2019 10:33 PM
35	Caucasian	11/15/2019 10:19 PM
36	white	11/15/2019 10:15 PM
37	latinx	11/15/2019 10:06 PM
38	Caucasian	11/15/2019 9:05 PM
39	White	11/15/2019 8:38 PM
40	White	11/15/2019 7:55 PM
41	White	11/15/2019 7:19 PM
42	White	11/15/2019 7:11 PM
43	Caucasian	11/15/2019 7:04 PM

44	na	11/15/2019 6:58 PM
45	white	11/15/2019 6:35 PM
46	white	11/15/2019 6:10 PM
47	White	11/15/2019 5:49 PM
48	W	11/15/2019 5:46 PM
49	Canadian	11/15/2019 5:05 PM
50	Caucasian	11/15/2019 4:45 PM
51	White	11/15/2019 4:44 PM
52	Caucasian	11/15/2019 4:33 PM
53	blanco	11/15/2019 4:32 PM
54	White	11/15/2019 4:22 PM
55	White	11/15/2019 4:15 PM
56	White	11/15/2019 4:08 PM
57	Caucasian	11/15/2019 3:55 PM
58	White	11/15/2019 3:50 PM
59	Hispanic	11/15/2019 3:44 PM
60	white	11/15/2019 3:33 PM
61	white	11/15/2019 3:28 PM
62	caucasian	11/15/2019 3:20 PM
63	White	11/15/2019 3:15 PM
64	White	11/15/2019 3:08 PM
65	White	11/15/2019 3:00 PM
66	Hispanic	11/15/2019 2:54 PM
67	White	11/15/2019 2:53 PM
68	Caucasian	11/15/2019 2:51 PM
69	White	11/15/2019 2:37 PM
70	White	11/15/2019 2:28 PM
71	white	11/15/2019 1:34 PM
72	Latino	11/15/2019 9:05 AM
73	Caucasian	11/15/2019 6:37 AM
74	White	11/15/2019 6:02 AM
75	White	11/15/2019 5:13 AM
76	White	11/15/2019 3:13 AW
77	White	
		11/15/2019 3:46 AM
78	White/Hispanic	11/15/2019 2:26 AM
79	White	11/15/2019 2:08 AM
80	White	11/15/2019 2:07 AM
81	Hispanic	11/15/2019 1:01 AM
82	White	11/15/2019 12:59 AM
83	White	11/14/2019 10:07 PM
84	white	11/14/2019 9:43 PM
85	Caucasian	11/14/2019 3:33 PM
86	Caucasian	11/14/2019 3:16 PM
87	Caucasian	11/14/2019 3:28 AM
88	n/a	11/13/2019 9:22 PM
89	wh	11/13/2019 5:25 PM
90	White	11/12/2019 11:52 PM
91	Caucasian	11/12/2019 8:03 PM
92	W	11/12/2019 7:34 PM

93	Anglo	11/12/2019 12:20 PM
94	White	11/12/2019 3:14 AM
95	White	11/12/2019 12:14 AM
96	White	11/11/2019 11:01 PM
97	White	11/11/2019 9:57 PM
98	White	11/11/2019 9:31 PM
99	White	11/11/2019 8:05 PM
100	Hispanic	11/11/2019 7:34 PM
101	white	11/11/2019 6:55 PM
102	White	11/11/2019 6:44 PM
103	Caucasian/Hispanic	11/11/2019 6:32 PM
104	Mixed race	11/11/2019 5:46 PM
L05	Caucasian	11/11/2019 5:39 PM
106	Caucasian	11/11/2019 5:35 PM
107	caucasian	11/11/2019 5:31 PM
L08	Caucasian	11/11/2019 5:24 PM
109	White	11/11/2019 4:46 PM
110	caucasian	11/11/2019 4:43 PM
111	White	11/11/2019 4:22 PM
112	white	11/11/2019 3:32 PM
L13	Asian	11/11/2019 3:25 PM
L14	Hispanic/Latino	11/11/2019 3:11 PM
L15	Caucasian	11/11/2019 2:33 PM
L16	Hispanic, white	11/11/2019 2:22 PM
L17	white	11/11/2019 2:08 PM
118	Anglo	11/11/2019 2:08 PM
L19	Caucasian	11/11/2019 2:05 PM
120	White	11/11/2019 6:30 AM
121	Cuban	11/11/2019 3:36 AM
122	white	11/11/2019 3:27 AM
L23	Hispanic	11/11/2019 3:19 AM
L24	white	11/11/2019 1:59 AM
125	White	11/11/2019 12:54 AM
126	Caucasian	11/10/2019 10:46 PM
127	caucasion	11/10/2019 10:18 PM
128	White	11/10/2019 10:07 PM
129	Latina	11/10/2019 8:36 PM
130	anglo	11/10/2019 6:59 PM
131	white	11/10/2019 6:24 PM
L32	caucasian	11/10/2019 5:56 PM
L33	Caucasian	11/10/2019 5:49 PM
134	Caucasian	11/10/2019 5:48 PM
L35	Latino	11/10/2019 4:29 PM
136	White	11/10/2019 4:16 PM
137	white	11/10/2019 3:25 PM
L38	Latino	11/10/2019 3:22 PM
.39	Latino	11/10/2019 2:25 PM

140	White	11/10/2019 2:13 PM
141	Caucasian	11/10/2019 1:49 PM
142	Caucasian	11/10/2019 10:42 AM
143	White	11/10/2019 8:57 AM
144	Caucasian	11/10/2019 5:44 AM
145	White	11/10/2019 5:27 AM
146	White	11/10/2019 4:53 AM
147	Asian/White	11/10/2019 3:49 AM
148	white	11/10/2019 3:35 AM
149	White	11/10/2019 3:18 AM
150	White	11/10/2019 2:37 AM
151	Caucasian - non-Hispanic	11/10/2019 2:18 AM
152	White	11/10/2019 1:12 AM
153	White	11/10/2019 1:04 AM
154	asian	11/10/2019 12:31 AM
155	White	11/9/2019 11:28 PM
156	White	11/9/2019 11:17 PM
157	white	11/9/2019 10:29 PM
158	White	11/9/2019 9:59 PM
159	Caucasion	11/9/2019 9:28 PM
160	white	11/9/2019 9:25 PM
161	White	11/9/2019 9:24 PM
162	Asian American	11/9/2019 9:23 PM
163	White, non Hispanic	11/9/2019 9:03 PM
164	White	11/9/2019 8:42 PM
165	American	11/9/2019 8:10 PM
166	Hispanic	11/9/2019 7:42 PM
167	white	11/9/2019 7:41 PM
168	White	11/9/2019 7:36 PM
169	White	11/9/2019 7:26 PM
170	Caucasian	11/9/2019 7:12 PM
171	Caucasian	11/9/2019 7:03 PM
172	white	11/9/2019 7:02 PM
173	Caucasen	11/9/2019 6:59 PM
174	Mixed	11/9/2019 6:47 PM
175	White	11/9/2019 6:47 PM
176	White	11/9/2019 6:44 PM
177	white	11/9/2019 6:43 PM
178	white, Irish	11/9/2019 6:40 PM
179	Caucasian	11/9/2019 6:38 PM
180	Hispanic	11/9/2019 6:37 PM
181	white	11/9/2019 6:33 PM
182	white	11/9/2019 6:32 PM
183	Caucasian	11/9/2019 6:31 PM
	Caucasian	11/9/2019 6:27 PM
184		
	anglo	11/9/2019 6:26 PM
184 185 186	anglo White	11/9/2019 6:26 PM 11/9/2019 6:20 PM

188	White	11/9/2019 6:10 PM
189	Caucasian	11/9/2019 3:53 PM
190	Caucasian	11/8/2019 9:11 PM

Q12 What is your zip code? / ¿Cuál es su código postal?

Answered: 220 Skipped: 22

#	RESPONSES	DATE
1	78721	11/22/2019 12:25 AM
2	78701	11/21/2019 11:19 PM
3	78701	11/21/2019 9:01 PM
4	78701	11/21/2019 9.01 F.W
5	78701	11/21/2019 7:21 PM
6	78701	11/21/2019 7:18 PM
7	78701	11/21/2019 6:39 PM
8	78701	11/21/2019 1:35 PM
9	78701	11/20/2019 2:50 PM
10	78701	11/20/2019 2:10 PM
11	78681	11/19/2019 9:19 PM
12	78705	11/19/2019 7:40 PM
13	78701	11/19/2019 5:57 PM
14	78749	11/19/2019 4:42 PM
15	78703	11/19/2019 2:00 AM
16	78702	11/18/2019 11:10 PM
17	78745	11/18/2019 9:00 PM
18	78701	11/18/2019 8:57 PM
19	78703	11/18/2019 8:53 PM
20	78746	11/18/2019 7:43 PM
21	78703	11/18/2019 7:22 PM
22	78703	11/18/2019 6:36 PM
23	78717	11/18/2019 4:30 PM
24	78702	11/18/2019 3:45 PM
25	78727	11/18/2019 2:29 PM
26	78734	11/18/2019 4:35 AM
27	78703	11/18/2019 2:11 AM
28	78704	11/17/2019 11:25 PM
29	78751	11/17/2019 11:13 PM
30	78702	11/17/2019 8:29 PM
31	78701	11/17/2019 6:15 PM
32	78722	11/17/2019 5:59 PM
33	78701	11/17/2019 3:24 AM
34	78741	11/16/2019 5:13 PM
35	78701	11/16/2019 1:11 PM
36	78701	11/16/2019 7:44 AM
37	78704	11/16/2019 7:06 AM
38	78722	11/16/2019 6:58 AM
39	78702	11/16/2019 2:50 AM
40	78702	11/16/2019 2:07 AM
41	78701	11/15/2019 2.07 AW 11/15/2019 10:52 PM
42	78735	11/15/2019 10:33 PM
43	78746	11/15/2019 10:19 PM

78704 78702	11/15/2019 10:15 PM
79702	
16102	11/15/2019 10:06 PM
78701	11/15/2019 9:31 PM
78701	11/15/2019 9:05 PM
78757	11/15/2019 8:38 PM
78751	11/15/2019 7:55 PM
78705	11/15/2019 7:19 PM
78723	11/15/2019 7:11 PM
78746	11/15/2019 7:04 PM
na	11/15/2019 6:58 PM
78704	11/15/2019 6:35 PM
78759	11/15/2019 6:10 PM
78741	11/15/2019 5:49 PM
78741	11/15/2019 5:46 PM
78723	11/15/2019 5:05 PM
78757	11/15/2019 4:45 PM
78753	11/15/2019 4:44 PM
78703	11/15/2019 4:33 PM
78704	11/15/2019 4:32 PM
78702	11/15/2019 4:22 PM
78748	11/15/2019 4:15 PM
78757	11/15/2019 4:08 PM
78701	11/15/2019 4:05 PM
78701	11/15/2019 3:55 PM
78703	11/15/2019 3:50 PM
78741	11/15/2019 3:44 PM
78741	11/15/2019 3:33 PM
78731	11/15/2019 3:28 PM
78701	11/15/2019 3:20 PM
78704	11/15/2019 3:15 PM
78704	11/15/2019 3:09 PM
78701	11/15/2019 3:08 PM
78704	11/15/2019 3:00 PM
78705 & 78753 - Rent in 05 - Own in 53	11/15/2019 2:54 PM
78704	11/15/2019 2:53 PM
78701	11/15/2019 2:51 PM
78702	11/15/2019 2:37 PM
78701	11/15/2019 2:28 PM
78739	11/15/2019 1:34 PM
78701	11/15/2019 9:05 AM
78660	11/15/2019 6:37 AM
78722	11/15/2019 6:02 AM
78751	11/15/2019 5:13 AM
78701	11/15/2019 4:54 AM
	11/15/2019 3:46 AM
78738	11/15/2019 3:46 AM 11/15/2019 2:26 AM
78738 78701	11/15/2019 2:26 AM
78738	
	78751 78705 78723 78746 na 78704 78759 78741 78741 78741 78723 78757 78703 78704 78702 78748 78701 78703 78741 78701 78701 78703 78741 78701 78701 78704 78701 78704 78705 78701 78704 78707 78701 78704 78701 78704 78705 78701 78704 78706 78707 78706 78707 78707 78701 78700

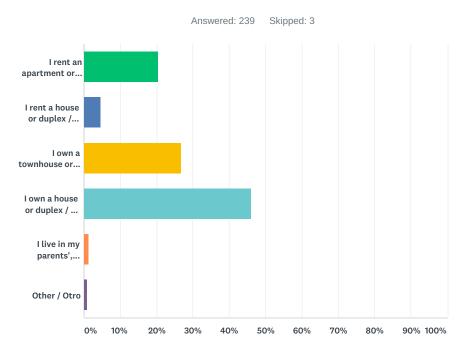
93	78701	11/15/2019 12:59 AM
94	78745	11/14/2019 10:07 PM
95	78704	11/14/2019 9:43 PM
16	78704	11/14/2019 3:33 PM
97	78731	11/14/2019 3:16 PM
98	78701	11/14/2019 3:28 AM
99	78735	11/13/2019 9:22 PM
L00	78701	11/13/2019 5:25 PM
L01	78757	11/12/2019 11:52 PM
L02	78733	11/12/2019 8:03 PM
.03	78704	11/12/2019 7:34 PM
.04	78731	11/12/2019 12:20 PM
.05	78701	11/12/2019 3:14 AM
.06	78721	11/12/2019 2:25 AM
.07	78721	11/12/2019 12:14 AM
L08	78702	11/11/2019 11:01 PM
.09	78701	11/11/2019 10:25 PM
.10	78746	11/11/2019 9:57 PM
.11	78702	11/11/2019 9:34 PM
.12	78726	11/11/2019 9:31 PM
.13	78741	11/11/2019 8:05 PM
14	78617	11/11/2019 7:34 PM
.15	78701	11/11/2019 6:55 PM
.16	78703	11/11/2019 6:44 PM
.17	78754	11/11/2019 6:32 PM
.18	78701	11/11/2019 5:46 PM
19	78701	11/11/2019 5:39 PM
.20	78727	11/11/2019 5:35 PM
21	78701	11/11/2019 5:31 PM
.22	78704	11/11/2019 5:24 PM
.23	78758	11/11/2019 4:46 PM
.24	78727	11/11/2019 4:43 PM
.25	78727	11/11/2019 4:22 PM
.26	78704	11/11/2019 3:32 PM
.27	78725	11/11/2019 3:30 PM
L28	78703	11/11/2019 3:25 PM
.29	78702	11/11/2019 3:11 PM
.30	78745	11/11/2019 2:33 PM
.31	78741	11/11/2019 2:22 PM
.32	78701	11/11/2019 2:08 PM
.33	78759	11/11/2019 2:08 PM
.34	78628	11/11/2019 2:05 PM
.35	78746	11/11/2019 6:30 AM
.36	7870@	11/11/2019 3:36 AM
.37	78746	11/11/2019 3:27 AM
38	78701	11/11/2019 3:19 AM
39	78702	11/11/2019 1:59 AM

140	78704	11/11/2019 12:54 AM
141	78704	11/10/2019 10:46 PM
142	78723	11/10/2019 10:18 PM
143	78702	11/10/2019 10:07 PM
144	78702	11/10/2019 8:36 PM
145	78703	11/10/2019 6:59 PM
146	78739	11/10/2019 6:24 PM
147	78701	11/10/2019 5:56 PM
148	78703	11/10/2019 5:49 PM
149	78703	11/10/2019 5:48 PM
150	78756	11/10/2019 4:29 PM
151	78701E	11/10/2019 4:16 PM
152	78704	11/10/2019 3:25 PM
153	78744	11/10/2019 3:22 PM
154	78744	11/10/2019 2:25 PM
155	78669	11/10/2019 2:13 PM
156	78746	11/10/2019 1:49 PM
157	78722	11/10/2019 1:23 PM
158	78757	11/10/2019 10:42 AM
159	78739	11/10/2019 8:57 AM
160	78681	11/10/2019 5:44 AM
161	78701	11/10/2019 5:27 AM
162	78752	11/10/2019 4:53 AM
163	78702	11/10/2019 3:49 AM
164	78701	11/10/2019 3:35 AM
165	78757	11/10/2019 3:18 AM
166	78756	11/10/2019 2:53 AM
167	78723	11/10/2019 2:37 AM
168	78703	11/10/2019 2:18 AM
169	78703	11/10/2019 1:12 AM
170	78731	11/10/2019 1:04 AM
171	78731	11/10/2019 12:31 AM
172	78702	11/10/2019 12:19 AM
173	Yes 78749	11/9/2019 11:43 PM
174	78731	11/9/2019 11:32 PM
175	78704	11/9/2019 11:28 PM
176	76226	11/9/2019 11:17 PM
177	78701	11/9/2019 10:29 PM
178	78704	11/9/2019 9:59 PM
179	78702	11/9/2019 9:28 PM
180	78746	11/9/2019 9:25 PM
181	78746	11/9/2019 9:24 PM
182	78704	11/9/2019 9:23 PM
183	78701	11/9/2019 9:03 PM
184	78741	11/9/2019 8:42 PM
185	78703	11/9/2019 8:21 PM
186	78704	11/9/2019 8:10 PM
187	78759	11/9/2019 7:42 PM

Rainey Street Trailhead Community Engagement #2 / Comentarios Públicos no. 2 acerca de Rainey Street Trailhead

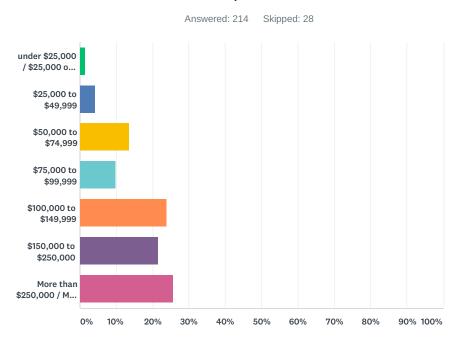
188	78701	11/9/2019 7:41 PM
189	78701	11/9/2019 7:36 PM
190	78703	11/9/2019 7:26 PM
191	78704	11/9/2019 7:12 PM
192	78701	11/9/2019 7:03 PM
193	78705	11/9/2019 7:02 PM
194	78734	11/9/2019 6:59 PM
195	78701	11/9/2019 6:54 PM
196	78703	11/9/2019 6:51 PM
197	78704	11/9/2019 6:47 PM
198	78701	11/9/2019 6:47 PM
199	78701	11/9/2019 6:45 PM
200	78703	11/9/2019 6:44 PM
201	78703	11/9/2019 6:43 PM
202	78702	11/9/2019 6:40 PM
203	78704	11/9/2019 6:38 PM
204	78681	11/9/2019 6:37 PM
205	78703	11/9/2019 6:36 PM
206	78704	11/9/2019 6:33 PM
207	78701	11/9/2019 6:32 PM
208	78703	11/9/2019 6:31 PM
209	78742	11/9/2019 6:27 PM
210	78734	11/9/2019 6:26 PM
211	78704	11/9/2019 6:22 PM
212	78701	11/9/2019 6:21 PM
213	78741	11/9/2019 6:20 PM
214	78704	11/9/2019 6:15 PM
215	78746	11/9/2019 6:13 PM
216	78746	11/9/2019 6:10 PM
217	78702	11/9/2019 6:10 PM
218	78756	11/9/2019 6:10 PM
219	78701	11/9/2019 3:53 PM
220	78701	11/8/2019 9:11 PM

Q13 Please describe where you currently live / Por favor describa dónde vive actualmente



ANSWER CHOICES	RESPONSES	
I rent an apartment or condo / Rento un apartmento o condominio	20.50%	49
I rent a house or duplex / Alquilo una casa o duplex	4.60%	11
I own a townhouse or condo / Soy dueño de un condominio	26.78%	64
I own a house or duplex / Soy dueño de una casa o duplex	46.03%	110
I live in my parents', relatives', friends' home / Vivo en la casa de mis padres parientes y amigos	1.26%	3
Other / Otro	0.84%	2
TOTAL		239

Q14 What is your approximate household income? / ¿Cuál es su ingreso familiar aproximado?



ANSWER CHOICES	RESPONSES	
under \$25,000 / \$25,000 o menos	1.40%	3
\$25,000 to \$49,999	4.21%	9
\$50,000 to \$74,999	13.55%	29
\$75,000 to \$99,999	9.81%	21
\$100,000 to \$149,999	23.83%	51
\$150,000 to \$250,000	21.50%	46
More than \$250,000 / Más de \$250,000	25.70%	55
TOTAL		214

Q15 Language spoken at home: / Idioma hablado en casa:

Answered: 208 Skipped: 34

#	RESPONSES	DATE
1	English	11/22/2019 12:25 AM
2	English	11/21/2019 11:19 PM
3	English	11/21/2019 10:20 PM
4	English	11/21/2019 9:01 PM
5	English	11/21/2019 7:50 PM
6	English	11/21/2019 7:21 PM
7	english	11/21/2019 7:18 PM
8	English	11/21/2019 6:39 PM
9	English/Cantonese	11/21/2019 1:35 PM
10	English	11/20/2019 2:50 PM
11	English	11/20/2019 2:10 PM
12	English	11/19/2019 9:19 PM
13	english	11/19/2019 7:40 PM
14	German	11/19/2019 5:57 PM
15	english	11/19/2019 4:42 PM
16	English	11/19/2019 2:00 AM
17	English	11/18/2019 11:10 PM
18	English	11/18/2019 9:00 PM
19	English	11/18/2019 8:57 PM
20	English	11/18/2019 7:43 PM
21	English	11/18/2019 7:22 PM
22	English	11/18/2019 6:36 PM
23	Ingles	11/18/2019 4:30 PM
24	English	11/18/2019 3:45 PM
25	English	11/18/2019 2:29 PM
26	english	11/18/2019 4:35 AM
27	English	11/18/2019 2:11 AM
28	english	11/17/2019 11:25 PM
29	English	11/17/2019 11:13 PM
30	English	11/17/2019 8:29 PM
31	english	11/17/2019 6:15 PM
32	English	11/17/2019 5:59 PM
33	English	11/16/2019 5:13 PM
34	English	11/16/2019 7:44 AM
35	English	11/16/2019 6:58 AM
36	english	11/16/2019 2:50 AM
37	English	11/16/2019 2:07 AM
38	English	11/15/2019 10:33 PM
39	English	11/15/2019 10:19 PM
40	English	11/15/2019 10:15 PM
41	Spanish	11/15/2019 10:06 PM
42	English	11/15/2019 9:31 PM
43	English	11/15/2019 9:05 PM
-	J -	

44	English	11/15/2019 8:38 PM
45	English	11/15/2019 7:55 PM
46	English	11/15/2019 7:19 PM
47	English	11/15/2019 7:11 PM
48	English	11/15/2019 7:04 PM
49	english	11/15/2019 6:58 PM
50	English	11/15/2019 6:35 PM
51	English	11/15/2019 6:10 PM
52	English	11/15/2019 5:49 PM
53	English	11/15/2019 5:46 PM
54	English	11/15/2019 5:05 PM
55	English	11/15/2019 4:45 PM
56	English	11/15/2019 4:44 PM
57	English	11/15/2019 4:33 PM
58	ingles	11/15/2019 4:32 PM
59	English	11/15/2019 4:22 PM
60	English	11/15/2019 4:15 PM
61	English	11/15/2019 4:08 PM
62	English	11/15/2019 4:05 PM
63	English	11/15/2019 3:55 PM
64	Egnlish	11/15/2019 3:50 PM
65	English/Spanish	11/15/2019 3:44 PM
66	English, German	11/15/2019 3:33 PM
67	english	11/15/2019 3:28 PM
68	English	11/15/2019 3:20 PM
69	English	11/15/2019 3:20 PM
70	English	11/15/2019 3:13 PM
71	English	11/15/2019 3:08 PM
72	English, Spanish	11/15/2019 3:00 PM
73	English , Spanish and ASL	
74		11/15/2019 2:54 PM 11/15/2019 2:53 PM
	English	
75	English	11/15/2019 2:51 PM
76 	English	11/15/2019 2:37 PM
77	English	11/15/2019 2:28 PM
78	English, Spanish	11/15/2019 9:05 AM
79	English	11/15/2019 6:37 AM
80	English	11/15/2019 6:02 AM
81	English	11/15/2019 5:13 AM
82	English	11/15/2019 4:54 AM
83	English	11/15/2019 3:46 AM
84	English	11/15/2019 2:26 AM
85	English	11/15/2019 2:08 AM
86	English	11/15/2019 2:07 AM
87	English	11/15/2019 1:30 AM
88	English	11/15/2019 1:01 AM
89	English	11/15/2019 12:59 AM
90	English	11/14/2019 10:07 PM
91	english	11/14/2019 9:43 PM
92	English	11/14/2019 3:33 PM

93	English	11/14/2019 3:16 PM
94	english	11/14/2019 3:28 AM
95	english	11/13/2019 9:22 PM
96	3nglish	11/13/2019 5:25 PM
97	English	11/12/2019 11:52 PM
98	English	11/12/2019 8:03 PM
99	е	11/12/2019 7:34 PM
100	English	11/12/2019 12:20 PM
L01	English, Dog	11/12/2019 3:14 AM
L02	English	11/12/2019 2:25 AM
L03	English	11/12/2019 12:14 AM
.04	English	11/11/2019 11:01 PM
.05	English	11/11/2019 9:57 PM
.06	English	11/11/2019 9:34 PM
.07	English	11/11/2019 9:31 PM
.08	English and ASL	11/11/2019 8:05 PM
.09	English	11/11/2019 7:34 PM
.10	English	11/11/2019 6:55 PM
.11	English	11/11/2019 6:44 PM
.12	English	11/11/2019 6:32 PM
.13	English	11/11/2019 5:46 PM
14	English	11/11/2019 5:39 PM
.15	English	11/11/2019 5:35 PM
.16	English	11/11/2019 5:31 PM
.17	English	11/11/2019 5:24 PM
.18	English	11/11/2019 4:46 PM
.19	english	11/11/2019 4:43 PM
.20	English	11/11/2019 4:22 PM
21	English	11/11/2019 3:32 PM
22	English	11/11/2019 3:30 PM
23	english	11/11/2019 3:25 PM
24	English	11/11/2019 3:11 PM
.25	English	11/11/2019 2:33 PM
.26	english	11/11/2019 2:22 PM
.27	english	11/11/2019 2:08 PM
.28	English	11/11/2019 2:08 PM
.29	English	11/11/2019 2:05 PM
.30	English	11/11/2019 6:30 AM
.31	English	11/11/2019 3:36 AM
.32	English	11/11/2019 3:27 AM
.33	English	11/11/2019 3:19 AM
.34	english	11/11/2019 1:59 AM
.35	English	11/11/2019 12:54 AM
.36	English	11/10/2019 10:46 PM
.37	English	11/10/2019 10:18 PM
.38	English	11/10/2019 10:07 PM
.39	English	11/10/2019 8:36 PM
	——————————————————————————————————————	11/10/2010 0.00 I W

140	English	11/10/2019 6:59 PM
141	English	11/10/2019 6:24 PM
142	english	11/10/2019 5:56 PM
143	English	11/10/2019 5:49 PM
144	English	11/10/2019 5:48 PM
145	English	11/10/2019 4:29 PM
146	English	11/10/2019 4:16 PM
147	english	11/10/2019 3:25 PM
148	English	11/10/2019 3:22 PM
149	Spanish / english	11/10/2019 2:25 PM
150	English	11/10/2019 2:13 PM
151	English	11/10/2019 1:49 PM
152	English	11/10/2019 1:23 PM
153	English	11/10/2019 10:42 AM
154	English	11/10/2019 8:57 AM
155	Spanish	11/10/2019 5:44 AM
156	English	11/10/2019 5:27 AM
157	English	11/10/2019 4:53 AM
158	English	11/10/2019 3:49 AM
159	english	11/10/2019 3:35 AM
160	English	11/10/2019 3:18 AM
161	English	11/10/2019 2:37 AM
162	English	11/10/2019 2:18 AM
163	English	11/10/2019 1:12 AM
164	English	11/10/2019 1:04 AM
165	english	11/10/2019 12:31 AM
166	English	11/9/2019 11:43 PM
167	English	11/9/2019 11:32 PM
168	English	11/9/2019 11:17 PM
169	english	11/9/2019 10:29 PM
170	English	11/9/2019 10:07 PM
171	English	11/9/2019 9:59 PM
172	English	11/9/2019 9:28 PM
173	English	11/9/2019 9:25 PM
174	English	11/9/2019 9:24 PM
175	English	11/9/2019 9:23 PM
176	English	11/9/2019 9:03 PM
177	English	11/9/2019 8:42 PM
178	English	11/9/2019 8:21 PM
179	English	11/9/2019 8:10 PM
180	English	11/9/2019 7:42 PM
181	English	11/9/2019 7:41 PM
182	English	11/9/2019 7:36 PM
183	English	11/9/2019 7:26 PM
184	English	11/9/2019 7:12 PM
185	English	11/9/2019 7:07 PM
186	English	11/9/2019 7:03 PM
187	English	11/9/2019 7:02 PM

Rainey Street Trailhead Community Engagement #2 / Comentarios Públicos no. 2 acerca de Rainey Street Trailhead

188	English	11/9/2019 6:59 PM
189	English	11/9/2019 6:47 PM
190	English	11/9/2019 6:47 PM
191	English	11/9/2019 6:45 PM
192	English	11/9/2019 6:44 PM
193	english	11/9/2019 6:43 PM
194	English	11/9/2019 6:40 PM
195	English	11/9/2019 6:38 PM
196	English	11/9/2019 6:37 PM
197	english	11/9/2019 6:33 PM
198	English	11/9/2019 6:32 PM
199	English	11/9/2019 6:31 PM
200	English	11/9/2019 6:27 PM
201	english	11/9/2019 6:26 PM
202	English	11/9/2019 6:21 PM
203	English	11/9/2019 6:20 PM
204	Е	11/9/2019 6:13 PM
205	English	11/9/2019 6:10 PM
206	English	11/9/2019 6:10 PM
207	English	11/9/2019 3:53 PM
208	English	11/8/2019 9:11 PM